

# Land Registry Compliant Map

COPY - not for registration purposes



Tailte  
Éireann

**CENTRE  
COORDINATES:**  
ITM 725695,702813

**PUBLISHED:** 22/08/2023  
**ORDER NO.:** 50352689\_1

**MAP SERIES:** 1:5,000  
1:2,500  
**MAP SHEETS:** 3847  
3847-D

**COMPILED AND PUBLISHED BY:**  
National Mapping Division of  
Tailte Éireann,  
Phoenix Park,  
Dublin 8,  
Ireland.  
D08F6E4

[www.tailte.ie](http://www.tailte.ie)

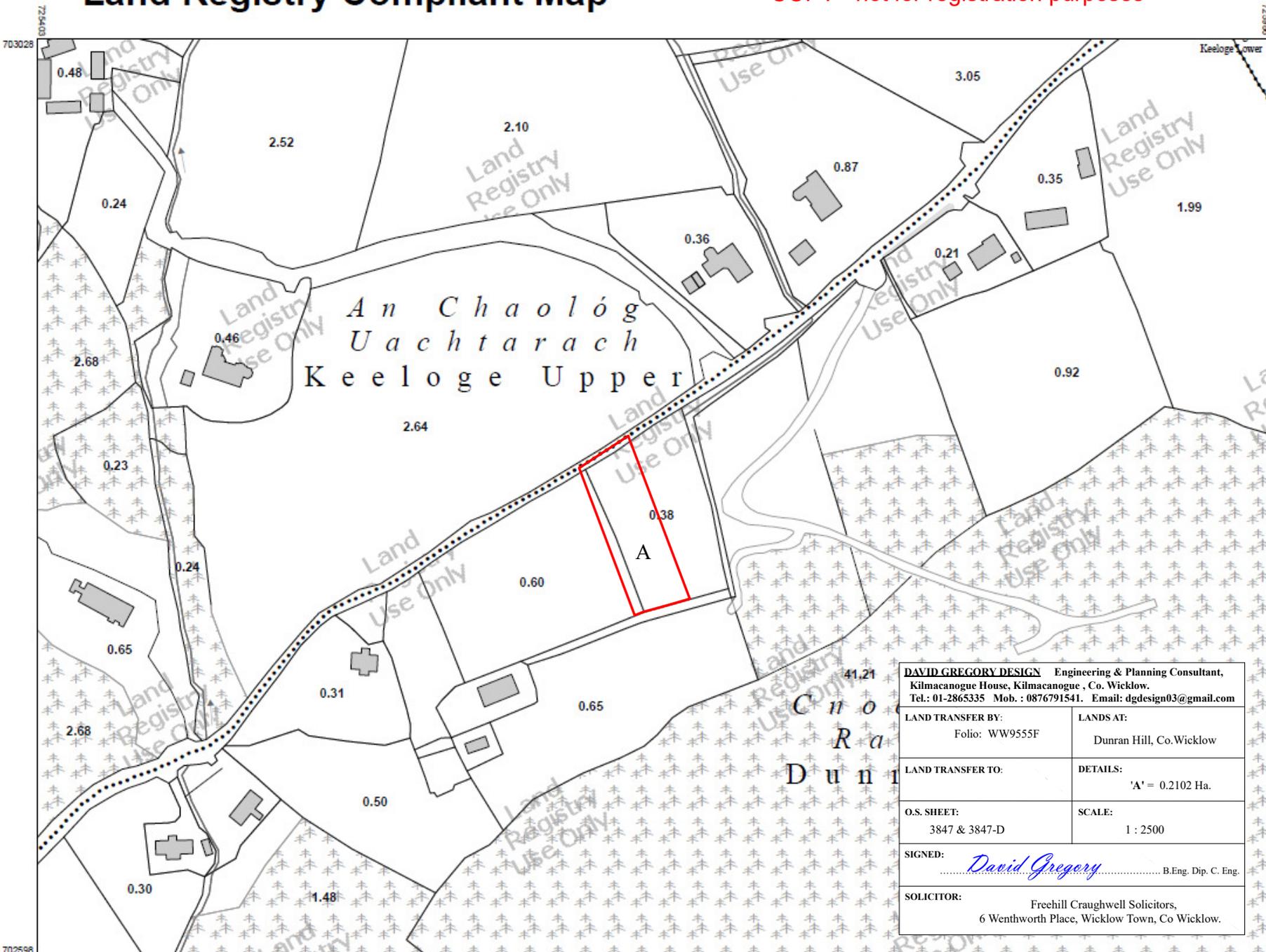
Any unauthorised reproduction  
infringes Tailte Éireann copyright.

No part of this publication may  
be copied, reproduced or transmitted  
in any form or by any means without  
the prior written permission of the  
copyright owner.

The representation on this map  
of a road, track or footpath  
is not evidence of the existence  
of a right of way.


Topographic maps produced by the  
National Mapping Division of Tailte  
Éireann never show legal property  
boundaries, nor do they show  
ownership of physical features.

© National Mapping Division of Tailte  
Éireann, 2023. All rights reserved.



**DAVID GREGORY DESIGN** Engineering & Planning Consultant,  
Kilmacanogue House, Kilmacanogue, Co. Wicklow.  
Tel.: 01-2865335 Mob.: 0876791541. Email: dgdesign03@gmail.com

<b>LAND TRANSFER BY:</b> Folio: WW9555F	<b>LANDS AT:</b> Dunran Hill, Co. Wicklow
<b>LAND TRANSFER TO:</b>	<b>DETAILS:</b> 'A' = 0.2102 Ha.
<b>O.S. SHEET:</b> 3847 & 3847-D	<b>SCALE:</b> 1 : 2500
<b>SIGNED:</b> <i>David Gregory</i> B.Eng. Dip. C. Eng.	
<b>SOLICITOR:</b> Freehill Craughwell Solicitors, 6 Wentworth Place, Wicklow Town, Co Wicklow.	



OUTPUT SCALE: 1:2,500

**CAPTURE RESOLUTION:**  
The map objects are only accurate to the  
resolution at which they were captured.  
Output scale is not indicative of data capture scale.  
Further information is available at:  
[www.osi.ie](http://www.osi.ie); search 'Capture Resolution'

**LEGEND:**  
To view the legend visit  
[www.osi.ie](http://www.osi.ie) and search for  
'Large Scale Legend'



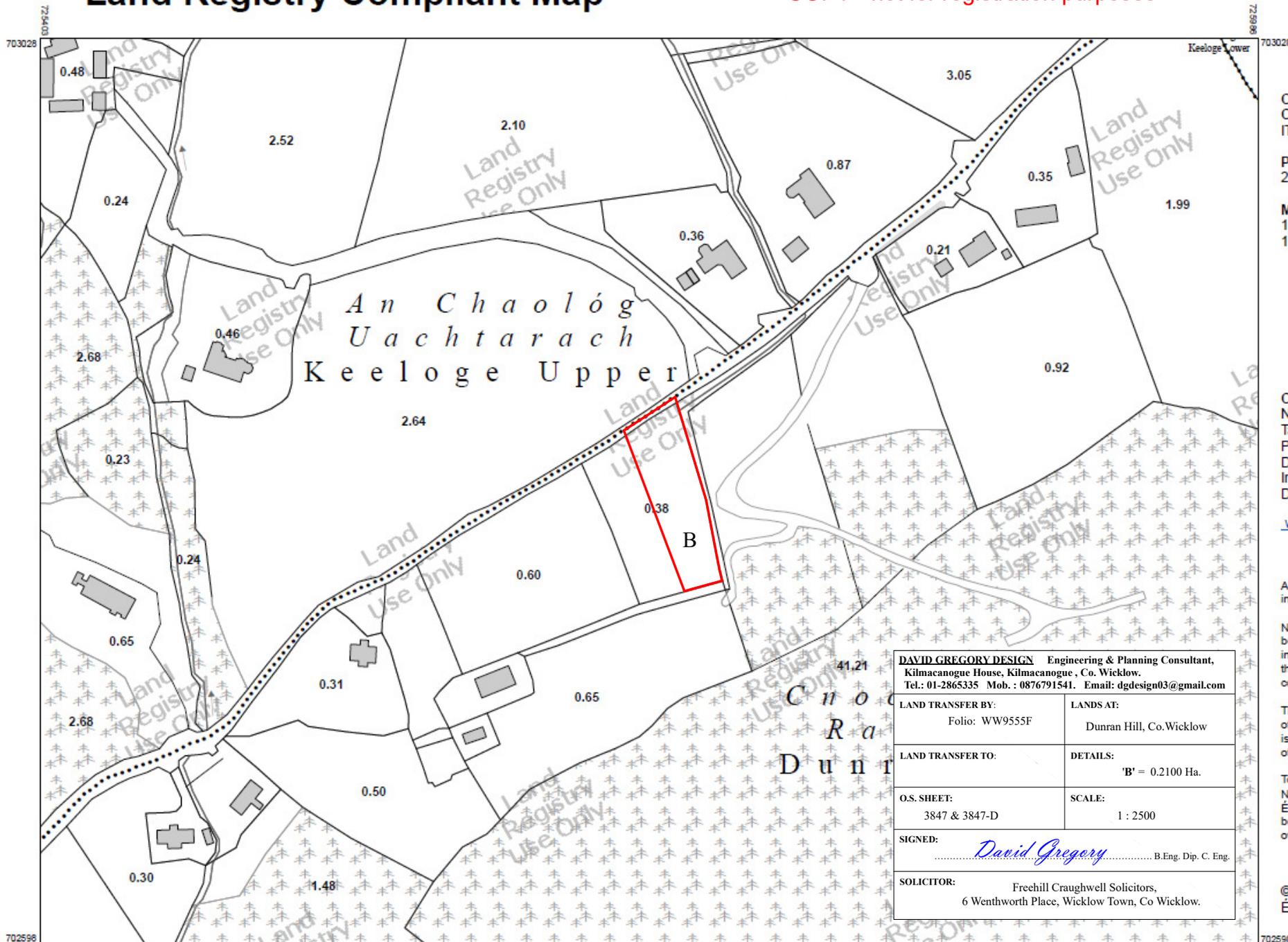
This map was produced by  
the National Mapping Division  
of Tailte Éireann, formerly  
Ordnance Survey Ireland (OSI)

# Land Registry Compliant Map

COPY - not for registration purposes



Tailte Éireann



**CENTRE COORDINATES:**  
ITM 725695,702813

**PUBLISHED:** 22/08/2023 **ORDER NO.:** 50352689\_1

**MAP SERIES:** 1:5,000 **MAP SHEETS:** 3847  
1:2,500 3847-D

**COMPILED AND PUBLISHED BY:**  
National Mapping Division of Tailte Éireann,  
Phoenix Park,  
Dublin 8,  
Ireland.  
D08F6E4

[www.tailte.ie](http://www.tailte.ie)

Any unauthorised reproduction infringes Tailte Éireann copyright.

No part of this publication may be copied, reproduced or transmitted in any form or by any means without the prior written permission of the copyright owner.

The representation on this map of a road, track or footpath is not evidence of the existence of a right of way.

Topographic maps produced by the National Mapping Division of Tailte Éireann never show legal property boundaries, nor do they show ownership of physical features.

© National Mapping Division of Tailte Éireann, 2023. All rights reserved.

**DAVID GREGORY DESIGN** Engineering & Planning Consultant,  
Kilmacanogue House, Kilmacanogue, Co. Wicklow.  
Tel.: 01-2865335 Mob.: 0876791541. Email: dgdesign03@gmail.com


<b>LAND TRANSFER BY:</b> Folio: WW9555F	<b>LANDS AT:</b> Dunran Hill, Co. Wicklow
--	--

<b>LAND TRANSFER TO:</b>	<b>DETAILS:</b> 'B' = 0.2100 Ha.
--------------------------	-------------------------------------

<b>O.S. SHEET:</b> 3847 & 3847-D	<b>SCALE:</b> 1 : 2500
-------------------------------------	---------------------------

**SIGNED:**  
..... *David Gregory* ..... B.Eng. Dip. C. Eng.

**SOLICITOR:**  
Freehill Craughwell Solicitors,  
6 Wenthworth Place, Wicklow Town, Co Wicklow.



OUTPUT SCALE: 1:2,500

**CAPTURE RESOLUTION:**  
The map objects are only accurate to the resolution at which they were captured. Output scale is not indicative of data capture scale. Further information is available at: [www.osi.ie](http://www.osi.ie); search 'Capture Resolution'

**LEGEND:**  
To view the legend visit [www.osi.ie](http://www.osi.ie) and search for 'Large Scale Legend'

